





First Accumulating Snow

Decision Support Briefing # 5 As of: 6:00 AM Saturday, December 9, 2017



What Has Changed?

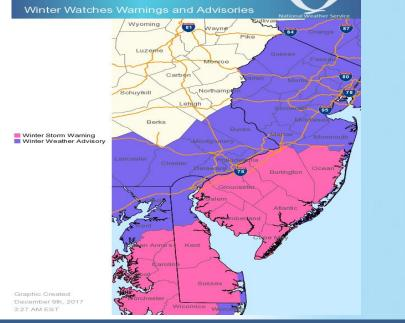
- ✓ Upgrade to Winter Storm Warning for Coastal Cape May.
- ✓ Winter Weather Advisory expanded for parts of northern NJ.



JATIONAL WEATHER SERVICE



Current Warnings and Advisories







| R-READY NATION | ٢ |
|----------------|---|
| | |

0

| Main Points | | | | | | |
|-------------------------|---|--|---|--|--|--|
| Hazard | Impacts | Location | Timing | | | |
| Snow (Warning Area) | Up to 5 inches of additional snow, highest amounts on untreated surfaces and grassy areas. | Central/Southern DE and MD and Southern NJ, mainly south of I-195 and east of I-95. | Today and tonight. | | | |
| Snow (Advisory Area) | Up to 5 inches of total snow, highest amounts on untreated surfaces and grassy areas. | Most of northern and coastal NJ, southeast PA, and northern DE and MD. | Today and tonight. | | | |
| Marine | Small Craft Advisories are now in effect. | NJ and DE coastal ocean waters and DE Bay. | DE ocean waters: until 5 pm Sunday. NJ ocean waters: 9 am Saturday to 5 pm Sunday. DE Bay: 6 am Sunday to 5 pm Sunday. | | | |
| | | | | | | |

Weather Forecast Office
Philadelphia/Mount Holly



@NWS_MountHolly



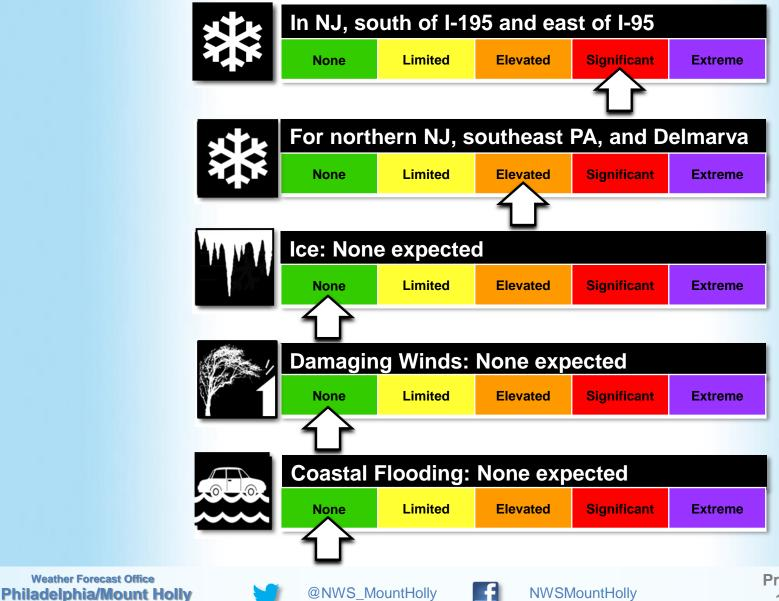
NWSMountHolly





٢

Summary of Greatest Impacts



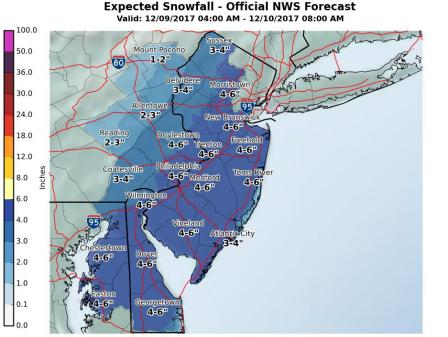




۲

Expected Snowfall

VATIONAL WEATHER SERVICE





National Weather Service Mount Holly, NJ 12/09/2017 04:07 AM EST



Storm Confidence:

 Confidence is high for the area's first snowfall today but confidence is average for snow amounts.

| Γ | Extreme | | | | | |
|----------|-------------|-----|----------|------|--|--|
| Impacts | Significant | | | X | | |
| | Elevated | | | | | |
| | Limited | | | | | |
| | None | | | | | |
| Γ | | Low | Moderate | High | | |
| | Confidence | | | | | |

Weather Forecast Office Philadelphia/Mount Holly



@NWS_MountHolly



NWSMountHolly

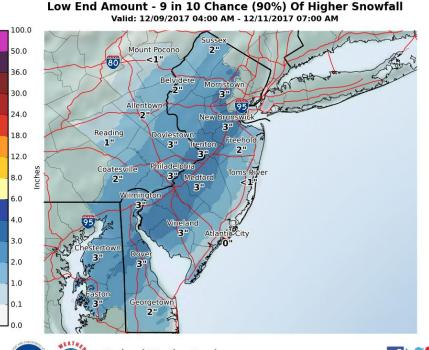




Probabilistic Snowfall Forecast

JATIONAL WEATHER SERVICE

Low End Potential 9 in 10 (90%) Chance of Higher Snowfall Than Depicted Below



National Weather Service Mount Holly, NJ 12/09/2017 04:50 AM EST Follow Us:

High End Potential 1 in 10 (10%) Chance of Higher Snowfall Than Depicted Below

High End Amount - 1 in 10 Chance (10%) Of Higher Snowfall

Valid: 12/09/2017 04:00 AM - 12/11/2017 07:00 AM 100.0 50.0 **5**" 80 36.0 30.0 Allentown 24.0 50 Reading 18.0 **5**" 7" 12.0 ladelph Coatesville nche Toms 6" Medford 8.0 **6**^a 6.0 4.0 Vineland 3.0 2.0 1.0 0.1 Georgetow 6" **National Weather Service** Follow Us: Mount Holly, NJ 12/09/2017 04:51 AM EST weather.gov/phi/winter

Weather Forecast Office Philadelphia/Mount Holly



@NWS_MountHolly



NWSMountHolly





Event Summary

- There has been a delay with the onset of snowfall mainly along and west of I-95. This may result in lower snowfall totals by the time event is over.
- ✓ High confidence for the area's first snowfall later today and into this evening.
- Winter Weather Advisories were expanded. Winter Storm Warnings remain in effect.
- ✓ Mainly a snow event with mixing along the coast.
- ✓ Highest accumulations south of I-195 and east of the I-95 corridor.

ONAL WEATHER SERVICE

- ✓ Most of the snow will fall this afternoon.
- Elevated to significant impacts expected, especially for areas with higher snow amounts...no icing, no coastal flooding, and no damaging winds.
- Tonight will turn much colder with all areas dropping below freezing. Any remaining snow or water on untreated roads, driveways, and sidewalks will likely re-freeze.

Weather Forecast Office Philadelphia/Mount Holly









Contact and Next Briefing Information

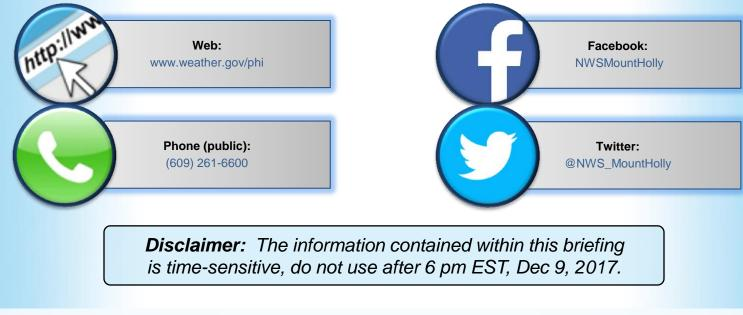


This is the final briefing unless conditions change considerably.

Briefing Webpage: www.weather.gov/media/phi/current_briefing.pdf



۲



Weather Forecast Office Philadelphia/Mount Holly



@NWS_MountHolly



NWSMountHolly